Maximizing your Investment in ArcGIS

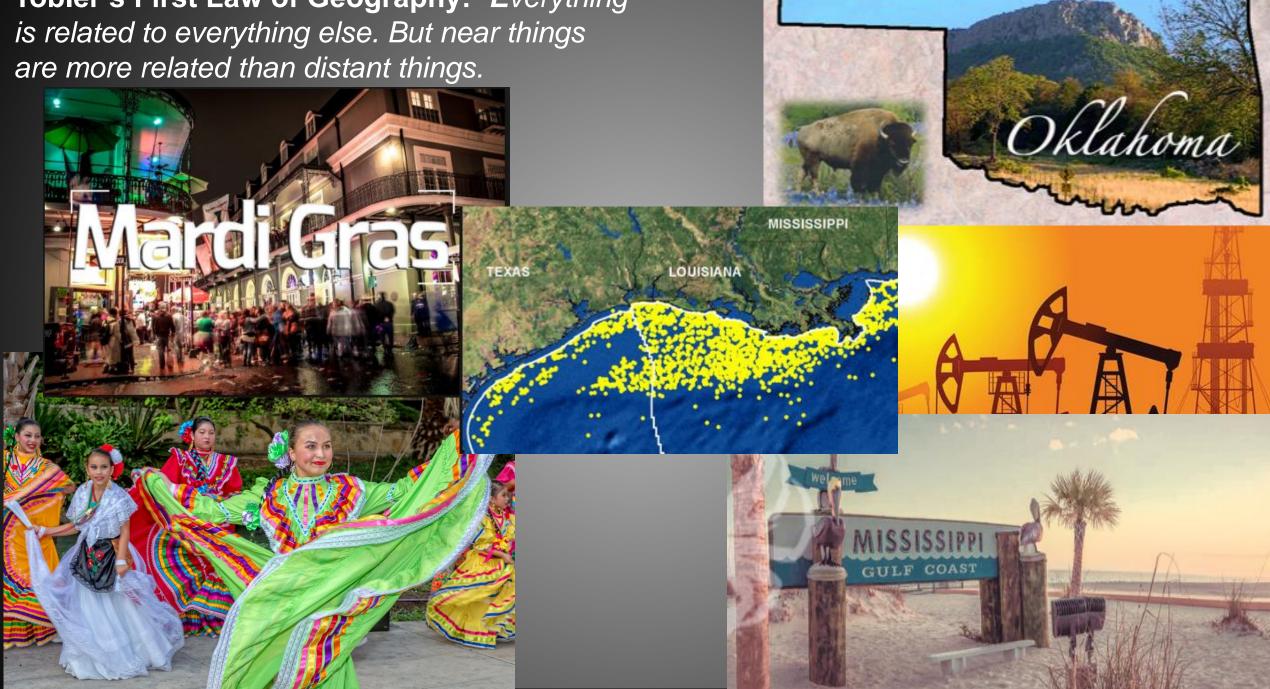
An insiders guide to navigating Esri to get what you need and grow your GIS

Jon Doherty, Esri Joseph Bowles, Esri customerresources solutionspartners developers Mobile Tpricing customerservice. Purchase oklahoma regionalofficeevents sanantonio Masteresri accountmanagementteam solutionengineers arcgis professionalservices **OMES**Discounts reement thewayforward personaluselicensing professionaldevelopment





Tobler's First Law of Geography: Everything





South Central Arc User Group

Established 1990

 $2019 = 29^{th} Year$




Esri Gulf Coast User Conference

GIS - Inspiring What's Next

October 10-11, 2018 | The Roosevelt, New Orleans, LA

2019 = 32st Year



Louisiana Remote Sensing GIS Workshop



Grow Innovate Succeed

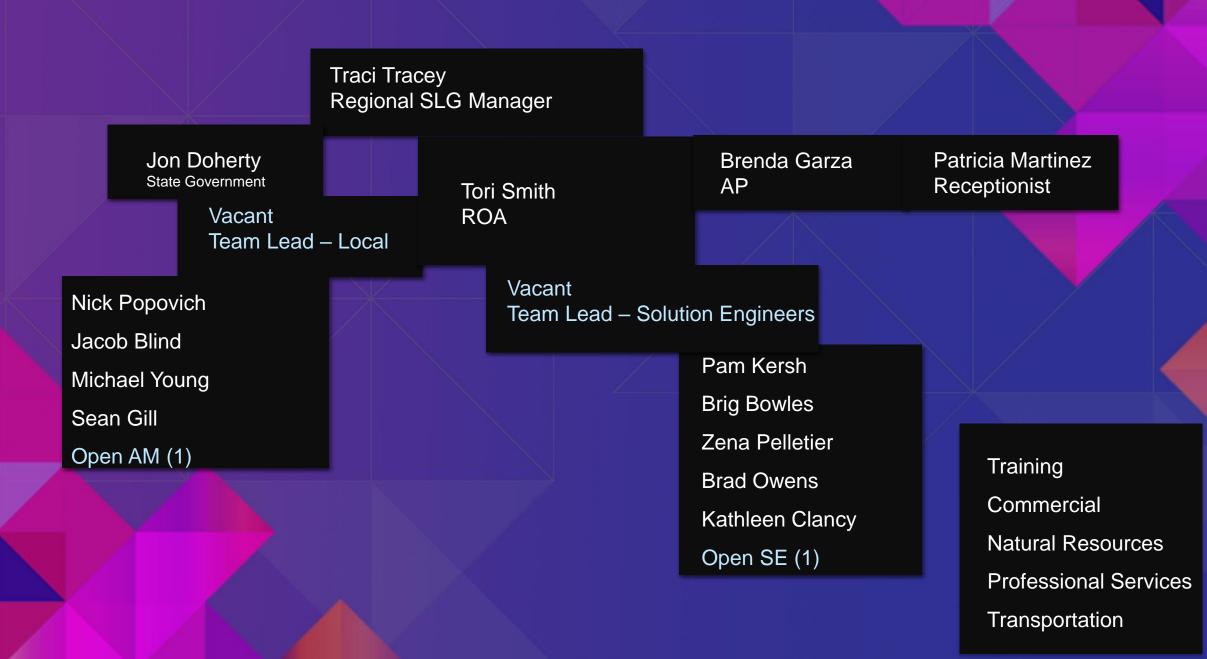
TEXAS FORUM

October 22 – 26, Austin, Texas

For three decades, the Texas GIS Forum has been the

Registration

San Antonio Office State and Local Government Team



Account Managers

 Jon Doherty Account Executive State Government



Jacob Blind Account Executive Local Government Tier (1-3)



Bryn Brum Account Executive Local Government Tier (4-5)



- Esri is privately owned we make decisions differently
- Executives exist to help you be more successful
- We don't get paid commissions

Solution Engineers

Between CSR and Tech Support... The Solution Engineer!

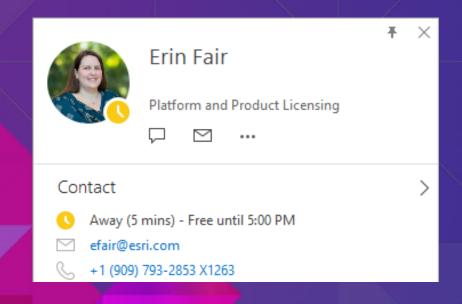


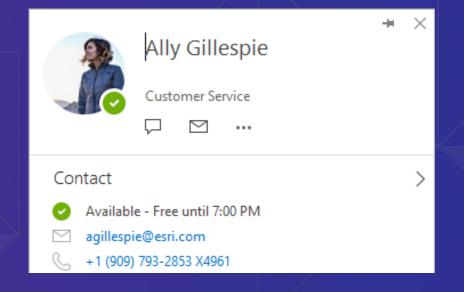


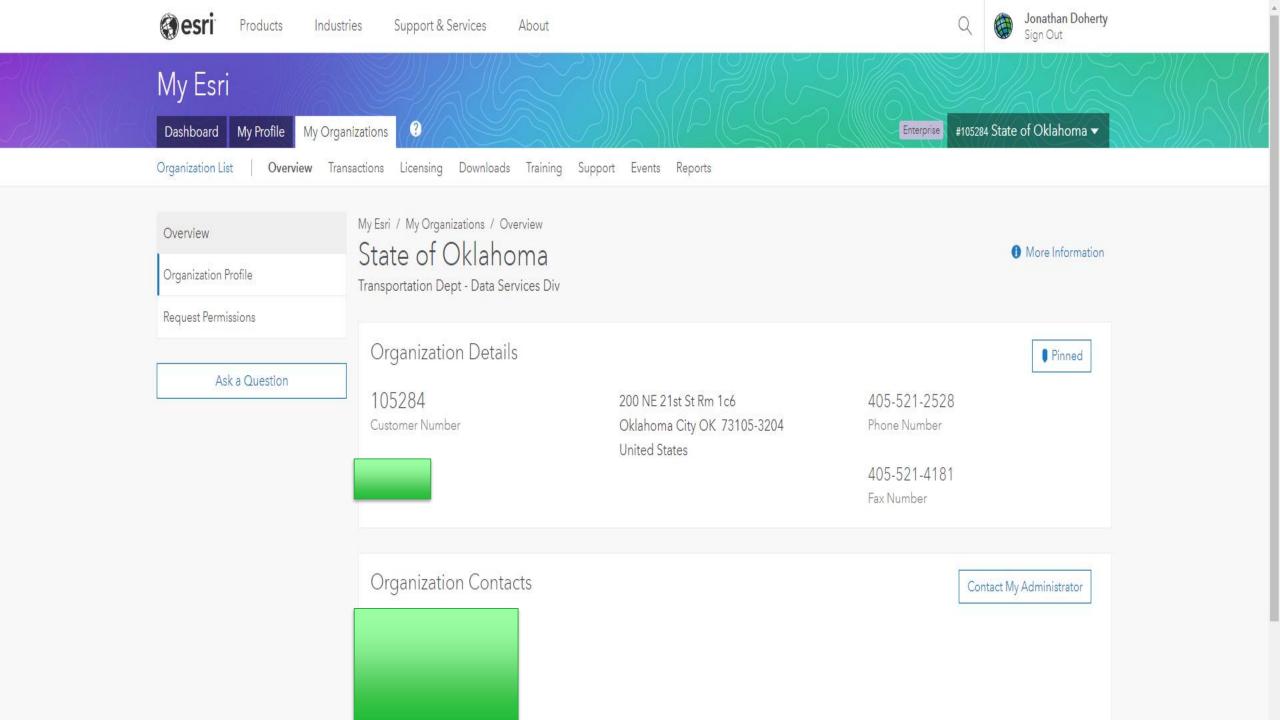
- The SE is a core member of the OK account team that assists the customer in implementing Esri software & solutions.
- Present GIS technical demonstrations of proposed solutions to technical and non-technical clients.
- SE's are:
 - SMEs of state government as well as a technical expert of Esri's complete platform
 - Problem Solvers
- Proactively craft & propose solutions that clarify how GIS brings business value for your customers by addressing the critical business challenges
- SE's Define & deliver platform strategies to customers that align the ArcGIS platform with their business.
- Bridges the gap between tech support and customer service.
 - Diagnose and issue to determine if you need technical support.

Customer Service/Inside Sales

- Ally Gillespie <u>agillespie@esri.com</u> +1 (909) 793-2853 X4961
- Erin Fair Insides Sales <u>efair@esri.com</u> +1 (909) 793-2853 X1263









s About



Jon Doherty jpdoherty@esri.com

Press F11 to exit full screen

ort Options 🔻

Contact Support

Technical Support



Contact Technical Support

Please select a country/region
United States

Esri Headquarters

- - _ _ _ Redlands, CA 92373-8100
- Report ArcGIS Online
 Service Disruption

派 Report Bug

Learn more about your support options on the Esri Support Services page.

If you have questions about your product, licensing, registration, or maintenance contract, please contact Esri Customer Service.

The features associated with these offerings are highlighted in the table below.

Sup	Support Features		Priority	Premium
000	New Software Releases	~	~	~
;	Patches and service packs	~	~	~
B	Unlimited Telephone Support	~	~	~
2	Live Remote Support	~	~	~
	Esri Online Support	~	~	~
<u></u>	Esri Support Customer Advocacy	~	~	~
	Knowledge Base	~	~	~
	Product Documentation	~	~	~
	GeoNet - The Esri Community	~	~	~
\Box	Priority Support and Routing		~	~
<u>O</u>	Local Business Hours Availability		~	~
°	Assigned Technical Account Manager			~
r!!1	24/7/365 Support Availability			~
©	24/7/365 Incident Work Clock			~
(!)	Daily Incident Status Updates			~
™	Proactive Information Sharing and Account Reviews			~
4	Enterprise Test Lab*			~

GeoNet

The Esri Community

Home

My News

Browse GeoNet ▼

Communities ▼

ArcGIS Ideas

Press F11

GeoNet Resource Hub

to exit full screen



HELPFUL LINKS

GeoNet Tools & Resources

Custom CodeSharing Site

Create Custom Streams

NEW QUESTIONS

support with python 27

ZoomDuration in JSAPI 4

Error: Unable to connect to ArcGIS Online

Raster Widgets for Web AppBuilder

North Arrow Selector Blank

Preserving GlobalID Values

Include a map in your survey

More Results

How to avoid rasterization cause by transparent layers?

Why the ArcGis return logs for the deleted services!

Workforce Dispatcher Assignment/Workers List Not Loading

Optimize Your My News Experience

Choosing the Right Content Type





News

Community News

All Activity

Following

MANNOUNCEMENT: Planned GeoNet Account Update: Deactivating Inactive GeoNet Accounts on January 18, 2019

TOP & TRENDING



Jamal NUMAN in ArcGIS Enterprise

23 hours ago

In which sense the pooling settings affect the performance of displaying services when consumed?

In which sense the pooling settings affect the performance of displaying services when consumed? For example, for the service indicated in the screenshot below, "the maximum number of instances per machine" is set to be 7. Does this mean that the if we have 9 CONCURRENT (simultaneous) users, then 7 of them will be able

B4 Q4

Keith Tate in My Esri

5 hours ago

North Arrow Selector Blank

Alex Beck in ArcGIS Pro

Our company has 17 users with an ArcGIS Desktop Basic Single Use License. All computers were loaded with the same version of the software, 10.5. Only one of our 17 GIS users is having a problem with inserting a North Arrow in ArcMap. It appears that their North Arrow Selector is empty and/or not loading the north arrows correctly. I

BO Q5

TOP & TRENDING

TOP & TRENDING

abdullah qasrawi in ArcGIS Enterprise

Enter a product name or keyword to narrow the list

Reset

Or, select a category: Core products

Apps

APIs / SDKs

Solutions



Learn ArcGIS



ArcGIS Pro



ArcGIS Enterprise



ArcGIS Online



ArcMap



ArcGIS for Developers



AppStudio for ArcGIS



ArcGIS API for JavaScript



ArcGIS API for Python



ArcGIS Business Analyst



ArcGIS Community Analyst



ArcGIS Earth



ArcGIS for Defense



ArcGIS for Electric



ArcGIS for Emergency Management



ArcGIS for Gas



ArcGIS for Inspire



ArcGIS for Local Government



ArcGIS for Parks and Gardens



ArcGIS for State Government



ArcGIS for Telecommunications



ArcGIS for Water



ArcGIS Hub



ArcGIS Maps for Adobe Creative Cloud















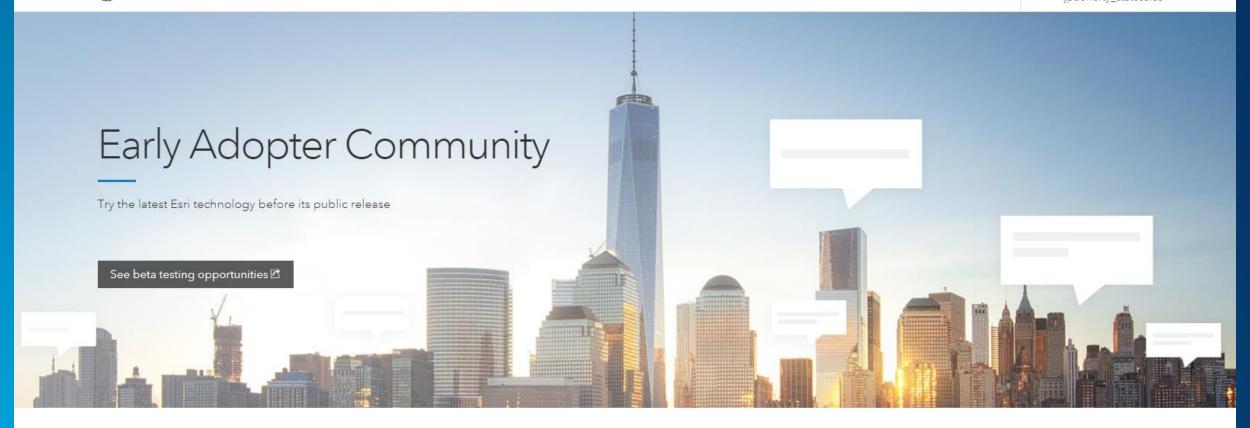


Products Industries

Support & Services

About





Your authoritative source for Esri's alpha and beta releases

This community represents a wide range of experience levels, environments, industries, security needs, and workflows. By joining our Early Adopter Community, you can have exclusive access to early release versions of Esri software. As a member of Esri's Early Adopter Community, you will have the opportunity to interact with Esri's development, product teams, and other like-minded community members. We are eager to hear your feedback on our early releases. You can share product feedback, contribute ideas and enhancement requests, and share thoughts and workflow questions on specific product forums within the Early Adopter Community.

If you become an active community member who provides helpful feedback, we may also select you for certain invite-only early adopter opportunities.

We look forward to joining you in making better Esri offerings.





Esri/OMES Master Purchase Agreement (MPA) ITSW1016-ESRI

- Contract Period: 05/21/2018 -- 05/21/2019
- Agreement Period: 05/22/2015 -- 05/21/2022
 - ESRI MPA Price List, E416SHM
 - All Esri Software @ 10% off list price
 - Includes:
 - Training & Coaching
 - Premium Support & Jumpstart and Workshop Packages (pre-defined services)
 - Esri Enterprise Advantage Program (EEAP)

- Professional Services Task Order Provision
- Custom Software, Technical Data
- Attachment A Sample Task Order
- Attachment B Time & Materials Rate Schedule
 - Pre-negotiated rates for services projects

https://www.ok.gov/dcs/solicit/app/solicitationDetail.php?conID=1983

State of Oklahoma Master Purchase Agreement Price List

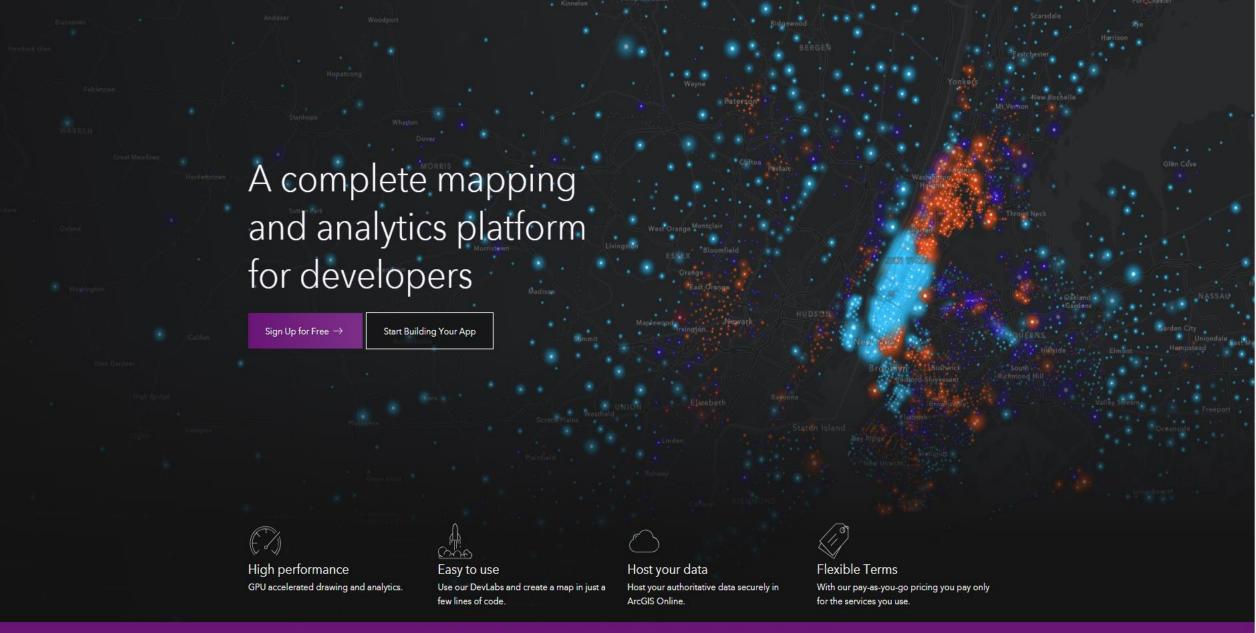
Share with purchasing

State-of-Oklahomax

MPA-Price-Listx

E417M-202018td

E417M-2Q2018¤						
Section Description						
Arc	ArcGIS-Desktop-Pricing					
	1¤	ArcGIS·Desktop·-·Concurrent·Use·-·Perpetual·License·Prices¤	°¤			
	Ή	ArcGIS-Desktop-Advanced-Concurrent-Use-Licensex	\$8,999.00			
	°μ	ArcGIS-Desktop-Standard-Concurrent-Use-Licensex	\$6,363.00			
	শ্ব	ArcGIS-Desktop-Basic-Concurrent-Use-Licensex	\$3,182.00			
:	1¤	ArcGIS·Desktop·-·Concurrent·Use·-·Maintenance·Prices¤	°¤			
	H	Primary-Maintenance-for-ArcGIS-Desktop-Advanced-Concurrent-Use-Licensex	\$3,030.00			
	a	Secondary-Maintenance-for-ArcGIS-Desktop-Advanced-Concurrent-Use-Licensex	\$1,212.00			
	Ή	Primary-Maintenance-for-ArcGIS-Desktop-Standard-Concurrent-Use-Licensex	\$1,515.00			
	a	Secondary-Maintenance-for-ArcGIS-Desktop-Standard-Concurrent-Use-Licensex	\$1,212.00			
	Ή	Primary-Maintenance-for-ArcGIS-Desktop-Basic-Concurrent-Use-Licensex	\$707.00			
	Ή	Secondary-Maintenance-for-ArcGIS-Desktop-Basic-Concurrent-Use-Licensex	\$505.00			
. :	1¤	ArcGIS·Desktop·Core·Extensions·Concurrent·Use·Perpetual·License·Prices¤	°¤			
	শ্ব	ArcGIS-Spatial-Analyst-for-Desktop-Concurrent-Use-Licensex	\$2,273.00			
	Ή	ArcGIS-3D-Analyst-for-Desktop-Concurrent-Use-Licensex	\$2,273.00			
	শ্ব	ArcGIS-Geostatistical-Analyst-for-Desktop-Concurrent-Use-Licensex	\$2,273.00			
	Ή	ArcGIS-Publisher-for-Desktop-Concurrent-Use-Licensex	\$2,273.00			
	Ħ	ArcGIS-Tracking-Analyst-for-Desktop-Concurrent-Use-Licensex	\$2,273.00			
	Ή	ArcGIS-Data-Interoperability-for-Desktop-Concurrent-Use-Licensex	\$2,273.00			
	Ή	ArcGIS-Network-Analyst-for-Desktop-Concurrent-Use-Licensex	\$2,273.00			
	Ħ	ArcGIS-Schematics-for-Desktop-Concurrent-Use-Licensex	\$2,273.00			
	শ্ব	ArcGIS-Workflow-Manager-for-Desktop-Concurrent-Use-Licensex	\$2,273.00			
	Ή	ArcGIS-Data-Reviewer-for-Desktop-Concurrent-Use-Licensex	\$2,273.00			
	a	ArcGIS-Image-Analyst-for-Pro-Concurrent-Use-Licensex	\$2,273.00			
:	1¤	ArcGIS·Desktop·Core·Extensions·-·Concurrent·Use·-·Maintenance·Prices¤	°¤			
	°t	Primary-Maintenance-for-ArcGIS-Spatial-Analyst-for-Desktop-Concurrent-Use-Licensex	\$505.00			
	¥	Secondary-Maintenance-for-ArcGIS-Spatial-Analyst-for-Desktop-Concurrent-Use-Licensex	\$202.00			



















Find out how Esri Consulting Services can help your business

1-888-377-4575

Contact Us 🗹

Consulting Services

Hands-on help from GIS experts, specialists, developers, and designers





Team up with subject matter experts

Engage with thought leaders who are experienced in implementing innovative systems and applications in your industry.



Access cutting-edge capabilities

Esri consultants and partners apply the latest GIS capabilities that give your organization a competitive edge.



Realize value sooner

Esri consultants help you demonstrate the value of your GIS investment through improved workflows, operations, and more.

ArcGIS Is Open and Interoperable

Open Standards and Formats

XLSForm GML SQL SLD SOAP WMTS KML LAS INSPIRE **Shapefiles IMDF** WCS IFC Web Scene (I3S) LERC CSW **WPS** REST OneGeology WFS WMS **JSON OPENDAP** WaterML netCDF GeoPackage **CityGML**

Direct Product Integration

... Many OGC Certifications

MS Office **SQL** Server **SharePoint** SAP HANA Azure Power BI Netezza Jupyter Notebook **Adobe Creative Cloud** Teradata AWS **Altibase** Python Oracle Hadoop AutoCAD Revit **PostgreSQL SQLite** Dameng

Open Software Architecture

Open Data Access Open APIs & SDKs Open-Source Integration

Open-Source Contributions Extensible Architecture Embeddable

Professional Development

Lifelong Learning

Esri Press MOOCs

Young Professionals Network Personal Use License

GeoNet Community Training Blogs

Podcasts Certification ArcNews & ArcUser

Unlimited E-Learning

Learning Plans







Cartography.

Learn ArcGIS Your Way

GIS Tutorial for CRIME ANALYSIS

ArcGIS Solutions Industry-Specific Apps, Maps, and Tools . . . Extending Your GIS

Dashboards





Rapidly Delivering Value . . . Implemented by Users, Partners, and Esri

Solution Products Directly Supporting Focused Workflows

Ready to Use







